PLATE 1 – THE SITE VIEWED FROM IMLAY STREET



PLATE 2 - THE SITE LOOKING WEST OPPOSITE NO. 2 WEECOON STREET










PLATE 5 – VIEW EAST AT COASTAL HEATH VEGETATION FROM FORESHORE



PLATE 6 – VIEW SOUTHEAST FROM TOP OF FORESHOREEMBANKMENT




PLATE 7 – VIEW TO NNW OF GEORGE BASS PARK FROM CENTRE OF FORESHORE




PLATE 8 – VIEW SOUTHWEST FROM WESTERN PART OF THE SITE OVER IMLAY STREET







PLATE 10 – VIEW NORTHWEST AT INTERFACE OF THE SITE AND NO. 1 WEECOON STREET







PLATE 12 – VIEW SOUTHWEST OVER SNUG COVE/ IMLAY STREET FROM CENTRE OF SITE





PLATE 14 – VIEW OF EXISTING WWTP ADJOINING FISH CO-OP





PLATE 16 - VIEW SOUTHEAST FROM CENTRE OF SITE OVER WEECOON STREET






PLATE 18 – VIEW OF STREETSCAPE ALONGWEECOON STREET LOOKING SOUTHWEST



PLATE 19 – VIEW OF SITE FROM GEORGE BASS PARK





PLATE 20 – ALTERNATE VIEW OF SITE FROM GEORGE BASS PARK






PLATE 22 – VIEW SOUTHEAST FROM 1-3 ALBERT TERRACE TOWARDS THE SITE






PLATE 24 - VIEW SOUTHEAST FROM THE MIDDLE OF WARRENS WALK

